


In Stokes Jones & Stokes


Figure 2-9 Project Flow Diagram: Permanent Facilities




Compressor Station Access Road (Photo Looking East)



Stock Pond Located in the Kirby Hills Just West of the Compressor Station (Photo Looking North)



Proposed Station Site (Photo Looking East Towards Shiloh Road)



Compressor Station Site and Flow Line (Photo Looking West)



Figure 2-10 Representative Photographs of the Kirby Hills Project Components



Kirby Hills Well Site S-10



Kirby Hills Well Site S-2 and Temporary Compressor Location



5246.05 002