

# State of California CASF Broadband Infrastructure Grant Application

AT&T's Submission – Application Item 01 – Project Summary

June 1, 2023

#### Submitted by:

AT&T Services, Inc. on behalf of its affiliate Pacific Bell Telephone Company d/b/a AT&T California 430 Bush Street, Suite 500 San Francisco, CA 94108

#### **Point of Contact:**

Email: rj2397@att.com

Ross Johnson Director – Regulatory External and Legislative Affairs Phone: 415-417-5028

#### Submitted to:

California CASF Broadband Infrastructure Program



**Proposal Validity Period**—The information and pricing contained in this response (the "Response" or the "Proposal") is valid for a period of one hundred eighty (180) days from the date written on the Proposal cover page, unless rescinded or extended in writing by AT&T.

Terms and Conditions—This Proposal is conditioned upon negotiation of mutually acceptable terms and conditions.

**Proposal Pricing**—Pricing proposed herein is based upon the specific product/service mix and locations outlined in this proposal and is subject to AT&T's proposed terms and conditions for those products and services. Any changes or variations in the proposed terms and conditions, the products/services/quantities, length of term, locations, and/or design described herein may result in different pricing. Prices quoted do not include applicable taxes, surcharges, or fees. In accordance with the tariffs or other applicable service agreement terms, Customer is responsible for payment of such charges.

**Providers of Service**—Subsidiaries and affiliates of AT&T Inc. provide products and services under the AT&T brand. AT&T Corp. is an AT&T company, is the proposer for itself and on behalf of its service-providing affiliates.

**Software**—Any software used with the products and services provided in connection with this Response will be governed by the written terms and conditions applicable to such software. Title to software remains with AT&T or its supplier. Customer must comply with all such terms and conditions, and they will take precedence over any agreement between the parties as relates to such software.

Copyright Notice and Statement of Confidentiality—©2023 AT&T Intellectual Property. All rights reserved. AT&T, the AT&T logo, and all other marks contained herein are trademarks of AT&T Intellectual Property and/or AT&T affiliated companies. All other AT&T marks contained herein are the property of their respective owners. The contents of the Proposal (except for pricing applicable to E-rate funded services) are unpublished, proprietary, and confidential and may not be copied, disclosed, or used, in whole or in part, without the express written permission of AT&T Intellectual Property or affiliated companies, except to the extent required by law and insofar as is reasonably necessary in order to review and evaluate the information contained herein.



## **Application Item 1 – Project Summary (Distributed Publicly)**

The applicant must submit a Project Summary, which Communications Division Staff will post on the CASF webpage. The applicant also must submit the Project Summary to the CASF Distribution List. The summary must include the following information:

Company/Applicant's name.

CPCN/U-Number or WIR or pending CPCN/WIR application number.

Contact person.

Project title.

Named project location (Community/County).

Project type (Last-mile or Hybrid Last-mile/Middle-mile).

Amount of CASF grant funding requested and project cost.

Map of the proposed project area.

The number of serviceable locations the proposed project will serve.

	Respondent Response
Company/Applicant's name	AT&T Services, Inc. on behalf of its affiliate Pacific Bell Telephone Company d/b/a AT&T California
CPCN/U-Number or WIR or pending CPCN/WIR application number	U-1001-C
Contact Person	Ross Johnson
	Phone: 415-417-5028
	Email: rj2397@att.com
Project Title	Dunnigan
Named Project Location	Dunnigan/Yolo County
(Community/ County)	Bullingary Tolo County
Project Type	Last mile
Amount of CASF grant funding requested and project cost.	\$3,035,076 (100%)



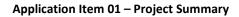














Map of the proposed project area

The number of serviceable locations the proposed project will serve.

617 Priority Eligible locations
252 Eligible locations
869 Total Eligible locations















If the project is requesting funding in an area with no internet connectivity, it must state the number of serviceable locations with no internet connectivity and the number of other CASF-eligible serviceable locations.

AT&T relied on the information available from the California Broadband Map to classify the serviceable locations for purposes of responding to this question:

Priority Eligible locations: 617 (< 10/1 or no internet connectivity)</li>

Eligible Locations: 252

Total Eligible Locations: 869

The maximum mbps download and upload speed currently offered to serviceable locations in the project area.

Based on the California Broadband Map, all eligible locations within the proposed project area are provided at speeds less than 25/3.

Median Household income of the project area.

The median household income for the proposed project area is as follows:

CBG	CBG Median Income (CPUC BB Map)
061130107014	\$0.00
061130106022	\$61,383.00
061130108002	\$46,901.00
061130114003	\$68,018.00
061130106023	\$48,125.00
061130108003	\$33,939.00
061130107011	\$183,869.00
061130113031	\$84,082.00
061130107012	\$71,985.00
061130114002	\$34,375.00
061130110013	\$67,865.00
061130113011	\$71,316.00
061130111011	\$53,201.00
061130114001	\$82,964.00
061130109023	\$80,938.00
061130111012	\$78,750.00















The number of businesses, anchor institutions and public safety locations in the project area that will receive new or improved service.

ANCHORNAME	ADDRESS	CITY	STATECODE	ZIP5	LATITUDE	LONGITUDE
SUMMER HOUSE INC.	206 5TH ST	WOODLAND	CA	95695	38.6795115	-121.7677128
TRUE CONNECTIONS COMMUNITY PROGRAMS, INC	405 L ST	DAVIS	CA	95616	38.54735	-121.734358
PINE TREE GARDENS WEST	607 11TH STREET	DAVIS	CA	95616	38.5542422	-121.7433562
TURNING POINT PINE TREE GARDENS	607 11TH STREET	DAVIS	CA	95616	38.5542422	-121.7433562
DCCNS	412 C STREET	DAVIS	CA	95616	38.545991	-121.743479
DISCOVERY PRESCHOOL	1020 F ST.	DAVIS	CA	95616	38.553959	-121.742164
DJUSD EARLY LEARNING CENTER AT VALLEY OAK	1400 E. 8TH STREET	DAVIS	CA	95616	38.552814	-121.733351
LITTLE FRIENDS MONTESSORI	1101 &1103 F STREET	DAVIS	CA	95616	38.554397	-121.7428116
LITTLE PIONEERS DAY CARE CENTER	205 RUSSELL STREET	WINTERS	CA	95694	38.519978	-121.972076
ST. JOHN'S PRESCHOOL & CHILDCARE CENTER	434 CLEVELAND STREET	WOODLAND	CA	95695	38.676451	-121.779886
ST. LUKE'S PRESCHOOL	515 SECOND ST	WOODLAND	CA	95695	38.675056	-121.771502
WINTERS PARENT NURSERY SCHOOL	208 4TH STREET	WINTERS	CA	95694	38.519494	-121.974869
YCOE VALLEY OAK	1400 EAST 8TH STREET	DAVIS	CA	95616	38.552814	-121.733351
YCOE VALLEY OAK CENTER EHS	1400 EAST 8TH STREET	DAVIS	CA	95616	38.552814	-121.733351
YMCA OF THE EAST BAY- WOODLAND	1285 LEMEN AVE	WOODLAND	CA	95776	38.68063433	-121.7622468

Page 5



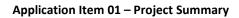














LITTLE PIONEERS DAY CARE CENTER	205 RUSSELL STREET	WINTERS	CA	95694	38.519978	-121.972076
ST. LUKE'S PRESCHOOL & NURSERY SCHOOL (INF)	515 SECOND STREET	WOODLAND	CA	95695	38.675056	-121.771502
YOLO COUNTY OFFICE OF EDUCATION LEMEN INFANT SITE	1230 1/2 LEMEN AVE.	WOODLAND	CA	95776	38.68013633	-121.7621927
CATALYST KIDS - NORTH DAVIS	607 EAST 14TH STREET	DAVIS	CA	95616	38.556902	-121.744296
YOLO COUNTY COURTHOUSE	1000 Main Street	Woodland	CA	95695	38.67693329	-121.767746
YOLO FIRE PROTECTION DISTRICT	37720 Sacramento Street	Yolo	CA	95697	38.7333868	-121.8080724
WOODLAND FIRE DEPARTMENT STATION 1	101 Court Street	Woodland	CA	95695	38.67920073	-121.7824984
DUNNIGAN RURAL FIRE PROTECTION DISTRICT	29145 Main Street	Dunnigan	CA	95937	38.88501271	-121.9680019
ALDERSON CONVALESCENT HOSPITAL	124 WALNUT STREET	WOODLAND	CA	95695	38.681559	-121.778532
WRS INC., ELLIOT PROGRAM	303 ELLIOT STREET	WOODLAND	CA	95695	38.681316	-121.777654
WRS INC., MARSHALL PROGRAM	1000 4TH STREET	WOODLAND	CA	95695	38.667708	-121.769937
COMFORT KEEPERS	123 COURT STREET	WOODLAND	CA	95695	38.679069	-121.781582
CO-OP HOME CARE	979 F ST SUITE A-1	DAVIS	CA	95616	38.553068	-121.742715
WE CARE 4 YOLO	1100 OAK AVE	DAVIS	CA	95616	38.5539733	-121.7523034
MARY L. STEPHENS DAVIS BRANCH LIBRARY	315 E. 14TH ST.	DAVIS	CA	95616	38.55638	-121.746


















V212 2224	07750	V01.0		05.00	00 70040	404 007
YOLO BRANCH LIBRARY	37750 SACRAMENTO ST.	YOLO	CA	95697	38.73312	-121.807
YOLO COUNTY LAW LIBRARY	204 FOURTH ST. STE A	WOODLAND	CA	95695	38.67969	-121.769
WOODLAND POLICE DEPARTMENT	1000 LINCOLN AVENUE	WOODLAND	CA	95695	38.6750971	-121.7677821
DINGLE ELEMENTARY SCHOOL YOLO COUNTY CHAPTER	625 ELM ST	WOODLAND	CA	95695	38.67340387	-121.7770855
ST. LUKE'S EPISCOPAL CHURCH YOLO COUNTY CHAPTER	ST.	WOODLAND	CA	95695	38.67536439	-121.7719324
CIVIC CENTER GYM YOLO COUNTY CHAPTER	23 RUSSELL BLVD	DAVIS	CA	95616	38.54629369	-121.745897
DAVIS SENOR CENTER YOLO COUNTY CHAPTER	646 A ST.	DAVIS	CA	95616	38.54850602	-121.7476867
WOODLAND SEVENTH-DAY ADEVENTIST CHURCH YOLO COUNTY CHAPTER	29 ELLIOT ST.	WOODLAND	CA	95695	38.68109307	-121.7826433
VETERANS' MEMORIAL CENTER YOLO COUNTY CHAPTER	203 E. 14TH ST.	DAVIS	CA	95616	38.55615925	-121.7475698
CACHE CREEK CONTINUATION HIGH SCHOOL YOLO COUNTY CHAPTER	14320 SECOND ST.	YOLO	CA	95697	38.73176514	-121.8077331
DUNNIGAN FIRE STATION YOLO COUNTY CHAPTER	29145 MAIN ST.	DUNNIGAN	CA	95937	38.88508231	-121.9708279
WOODLAND UNITED	212 Second Street	WOODLAND	CA	95695	38.5423428	-121.7461121















METHODIST CHURCH						
PATHWAY ASSEMBLY OF GOD	439 Second St.	WOODLAND	CA	95695	38.67608	-121.771525
PEACEFUL SHEEP	239 3Rd Street	Davis	CA	95616	38.5439318	-121.7454762
ST. JAMES ELEMENTARY	1215 B Street	Davis	CA	95616	38.554306	-121.747794
COMMUNITY CHRISTIAN ACADEMY	434 Cleveland Street	Woodland	CA	95695	38.676451	-121.779886
KING (MARTIN LUTHER) HIGH (Continuation)	635 B Street	Davis	CA	95616	38.548343	-121.74597
NORTH DAVIS ELEMENTARY	555 East 14th Street	Davis	CA	95616	38.556705	-121.74491
CACHE CREEK HIGH (Continuation)	145 Second Street	Yolo	CA	95697	38.731958	-121.80797
DINGLE ELEMENTARY	625 Elm Street	Woodland	CA	95695	38.672979	-121.77707
DAVIS SPECIAL EDUCATION PRE-SCHOOL	1400 East Eighth Street	Davis	CA	95616	38.552203	-121.73314

A description of the major infrastructure to be deployed: miles of planned fiber, Central Offices used, number of remote terminals/fiber huts/wireless towers to be built, and if an IRU is used.

AT&T proposes construction of a Fiber-to-the-Premises (FTTP) network. AT&T will deploy approximately 43 miles of fiber, in four central offices in Dunnigan/Yolo County. Because this is a fiber-based network, there are no remote terminals.

Estimated breakdown of aerial and underground installation.

AT&T estimates that it will deploy 35 miles aerial and 8 miles of underground (buried) fiber. Aerial fiber will be placed along existing conduit and utility poles. Underground (buried) fiber will be placed in existing Rights-of-way, or within private utility easements, on a limited basis.

Page 8















Major equipment expenses (e.g., number of remote terminals, optical line terminals, fiber switches, fiber distribution hubs, etc.)

Model	Part Number	Description
Nokia 7360		ISAM OLT. They are used to terminate the feeder fibers from various DAs.
Corning PFP- 288		Fiber cross connect cabinet 288 fibers. They provide the cross connect point between feeder fiber and distribution fiber
Corning PFP- 432		Fiber cross connect cabinet 432 fibers. They provide the cross connect point between feeder fiber and distribution fiber
Corning PFP- 864		Fiber cross connect cabinet 864 fibers. They provide the cross connect point between feeder fiber and distribution fiber
Corning Splitter 1 X 64		1 fiber in 64 fibers out optical splitter
Evol Terminals 4 port		Multi-port serving terminal. Connects the fiber drop from the customer's premise to the network.















### Estimated construction timeline.

AT&T will work diligently in conjunction with the State to develop an optimal work plan for a successful fiber build in California. Therefore, the timeline below, in Table 1, is illustrative only for the proposed project.

Table 1: Illustrative Construction Timeline

Anticipated Implementation Schedule for Phase 1	Month(s)	
Grant Funding Approval	Zero - Start	
Ministerial approval or Final Resolution		
Project Plan Development	1 through 10	
The local AT&T Network Planner will develop a collaborative plan to ensure a fully optimized fiber network is deployed that will provide California with a high performing broadband connection.		
Detailed Design Creation & Permitting	2 through 13	
The local AT&T Engineering team will provide the detailed design of the end-to-end fiber network from the central office to the customer premises locations. This includes following all required permit submittal processes to secure the necessary approval to place fiber facilities within the respective area.		
Cable Ordering & Receipt	5 through 14	
The local AT&T Scheduling Team will follow the detailed design provided by the AT&T engineering team to order the required fiber optic cable along with all associated material required. They will follow the open material orders to ensure timely receipt of material.		
Construction Cable & Equipment Placement	6 through 17	
The local AT&T Construction team will coordinate the placement of the buried and/or aerial fiber cable along with all associated equipment required to provide end-to-end connectivity, including handholes, flowerpots, fiber access points, etc.		
Construction Cable Splicing	9 through 18	















Description of proposed broadband project plan for which CASF funding is being requested, including the type of technology to be provided in the proposed service areas:

Download speed capabilities of proposed facilities.

Upload speed capabilities of proposed facilities.

With AT&T's FTTP project, the 869 CASF-eligible households will be able to choose among AT&T products with speeds up to 5 Gbps download and 5 Gbps upload. Consumers will also be able to elect services at 300/300 Mbps, 500/500 Mbps, 1000/1000 Mbps, 2000/2000 Mbps, or 5000/5000 Mbps and qualifying customers will be eligible for Access from AT&T Internet with speeds of 100/100 Mbps.

The project description will provide enough construction detail to enable a preliminary indication of the need for a California Environmental Quality Act (CEQA) review and if proposed project areas contains any environmentally sensitive areas. For example, when trenching is required, the applicant will state and describe the manner in which the site is to be restored, post-trenching.

AT&T believes this last-mile project is categorically exempt from CEQA as the fiber to be deployed that will be strung on existing poles is categorically exempt as Class 1, which applies to modifications to existing facilities. 14 C.C.R. § 15301. Any new areas of aerial fiber or buried fiber is categorically exempt under Class 3, which applies to the construction, installation, or conversion of a limited number of small facilities, structures, or equipment. 14 C.C.R. § 15303(d); see San Francisco Beautiful v. City and County of San Francisco (2014) 226 Cal.App.4th 1012 (court held that the installation of 726 above ground telecommunications cabinets and associated trenching and fiber throughout San Francisco was exempt under Class 3). All of the work is also within the Class 4 categorical exemption as Minor Alterations to Land. 14 C.C.R. § 15304

Identification of the leveraging of existing available facilities (e.g., interconnection in lieu of overbuilding existing facilities of another provider).

AT&T will overbuild its existing facilities in the proposed project area. This includes using any existing poles and/or Rights-of-way that are available.

A statement of whether the applicant is disputing the Broadband Map depiction of served status.

AT&T has utilized the information depicting served status as provided by the California Broadband Map as presented. AT&T respectfully requests the opportunity to review the served status of the project area should additional information become available.















A statement of whether the applicant is seeking Ministerial Review and, if so, information that the application meets all requirements for Ministerial Review.

AT&T believes that the project application meets the requirements for Ministerial Review:

- Applicant and project meet the program eligibility requirements
- The project will offer a low-income broadband plan at a co-pay amount (i.e., out-of-pocket expense) of \$15 or less per month
- The total grant does not exceed \$25,000,000
- AT&T expects this last-mile project to be California Environmental Quality Act (CEQA)-exempt
- The project cost is less than \$24,700 per serviceable location for wireline connections

An explanation of why any middle mile facilities in the proposed project are necessary for accessing the proposed last-mile infrastructure.

AT&T will not be requesting funding for middle-mile facilities.

A statement accepting the open access requirements for any middle mile facilities in the proposed project. Projects will interconnect with the statewide open-access middle mile network, where reasonable and feasible; if interconnection to the statewide middle mile network is not feasible or reasonable, a verifiable statement explaining why interconnection is not feasible or reasonable is also required.

The applicant may also use this summary information in its adoption and outreach efforts, i.e., in soliciting local government and community support for the proposed project, in disseminating information to their proposed communities/areas.

AT&T will not be requesting funding for middle-mile facilities.











