

RIVERSIDE TRANSMISSION RELIABILITY PROJECT

PHOTO SIMULATION VIEWPOINT LOCATION MAP









## **RIVERSIDE TRANSMISSION RELIABILITY PROJECT**

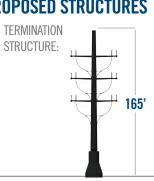
# VIEWPOINT 4 GOOSE CREEK GOLF CLUB

DATE: 05/10/2017 TIME: 12:29 PM

FOCAL LENGTH: 50.00MM **DIRECTION: SOUTHEAST** 

TOWER (LATTICE)

### PROPOSED STRUCTURES





OVERHEAD TRANSMISSION LINE

VIEWPOINT LOCATION

**UNDERGROUND TRANSMISSION LINE OPTION** 











# **RIVERSIDE TRANSMISSION RELIABILITY PROJECT**

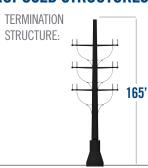
LIMONITE AVE - PAT'S RANCH RD

DATE: 05/10/2017

FOCAL LENGTH: 50.00MM

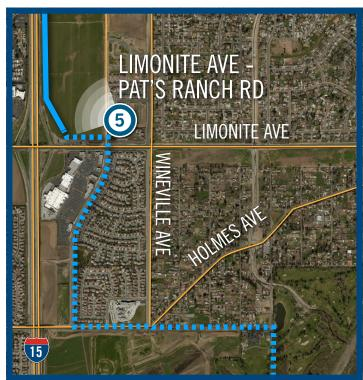
**DIRECTION: WEST/NORTHWEST** TIME: 12:45 PM

### PROPOSED STRUCTURES



TOWER (LATTICE)





OVERHEAD TRANSMISSION LINE

5 VIEWPOINT LOCATION

**UNDERGROUND TRANSMISSION LINE OPTION** 





